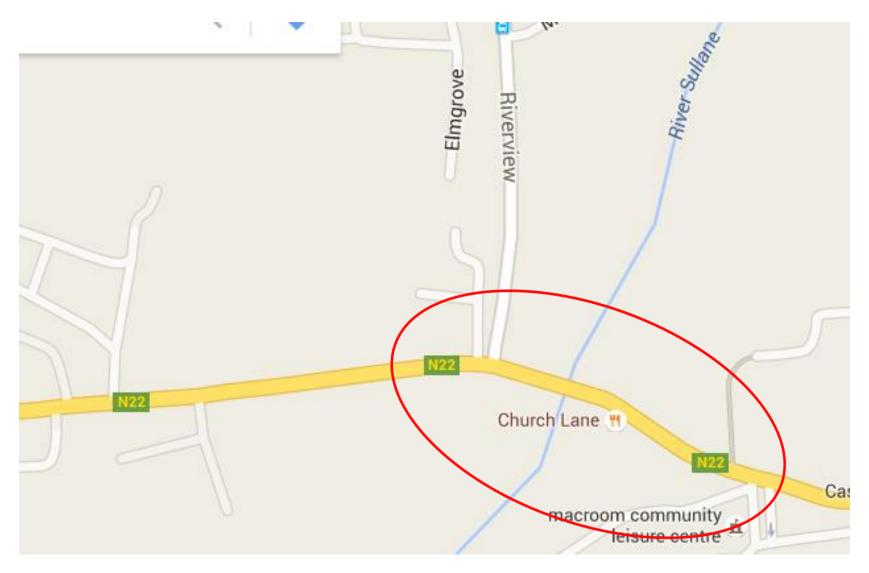
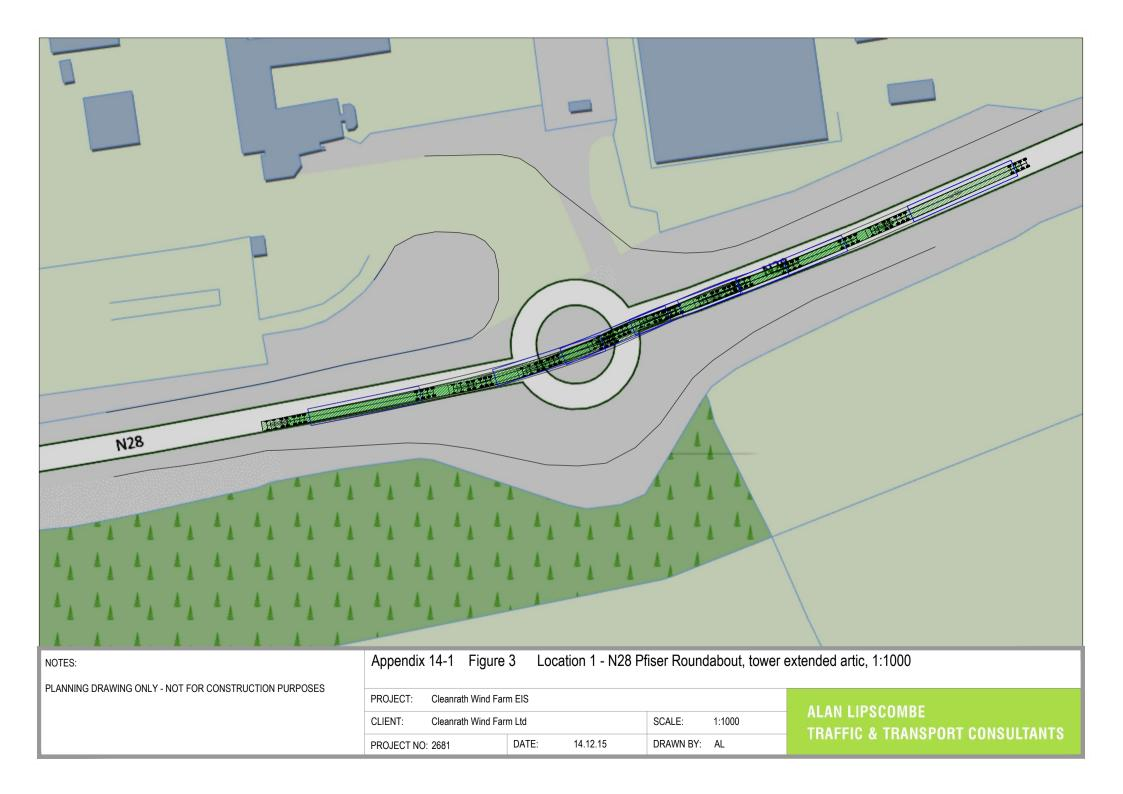


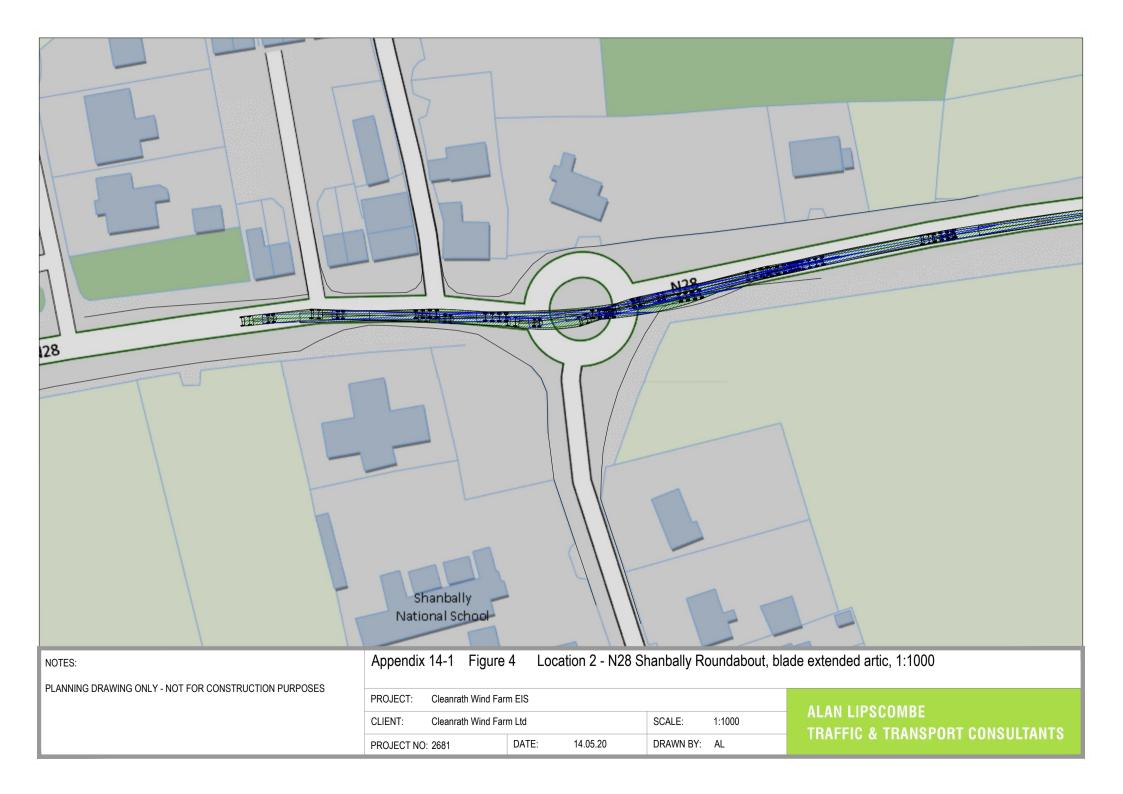
Appendix 14-1 - Figure 1a – Delivery Route on N22 from port at Ringaskiddy

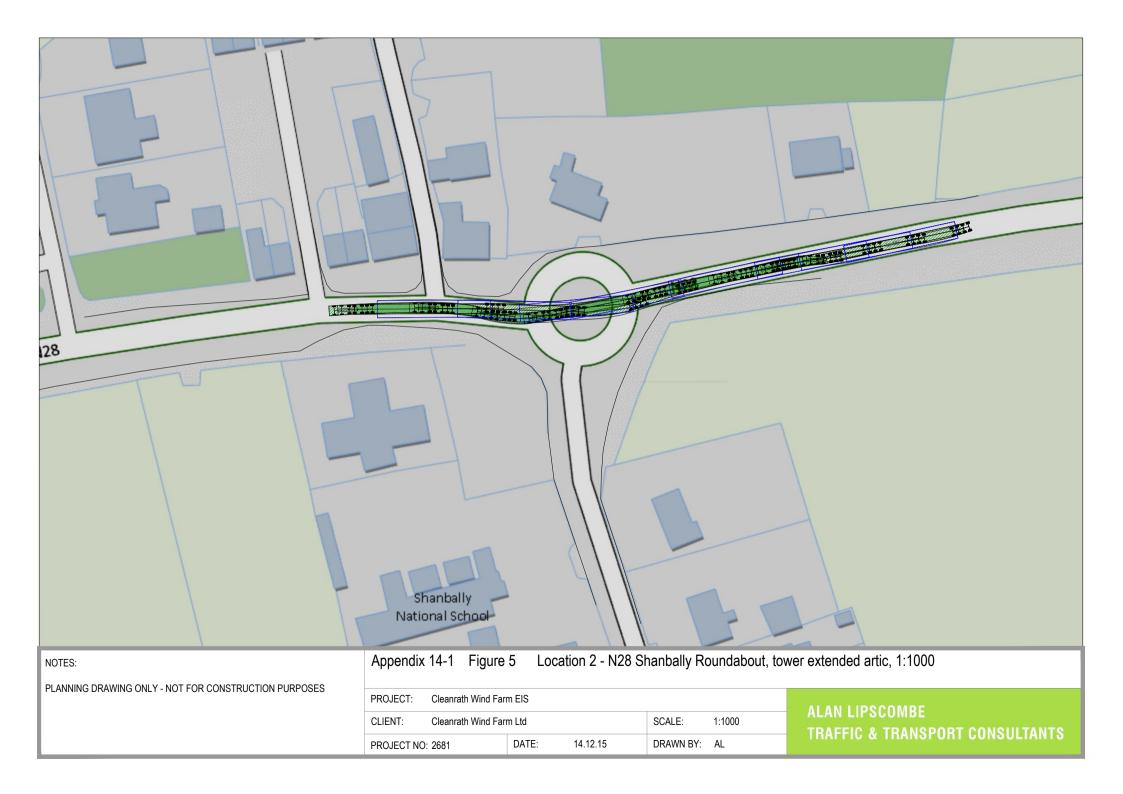


Appendix 14-1 - Figure 1b – Delivery Route on N22 through Macroom

N28	
	A A A A A
A. A. A. A. A. A. A.	
NOTES:	Appendix 14-1 Figure 2 Location 1 - N28 Pfiser Roundabout, blade extended artic, 1:1000
PLANNING DRAWING ONLY - NOT FOR CONSTRUCTION PURPOSES	PROJECT: Cleanrath Wind Farm EIS
	CLIENT: Cleanrath Wind Farm Ltd SCALE: 1:1000 ALAN LIPSCOMBE TRAFFIC & TRANSPORT CONSULTANTS
	PROJECT NO: 2681 DATE: 14.05.20 DRAWN BY: AL







NOTES: Appendix 14-1 Figure 6 Location 3 - N28 Shannonpark Round	dabout, blade extended artic, 1:1000			
PLANNING DRAWING ONLY - NOT FOR CONSTRUCTION PURPOSES PROJECT: Cleanrath Wind Farm EIS	PROJECT: Cleanrath Wind Farm EIS			
CLIENT: Cleanrath Wind Farm Ltd SCALE: 1:1000	ALAN LIPSCOMBE			
PROJECT NO: 2681 DATE: 14.05.20 DRAWN BY: AL	TRAFFIC & TRANSPORT CONSULTANTS			

NOTES:	Appendix 14-1 Figure	e 7 Location 3 - N28	Shannonpark Roundabout	t, tower extended artic, 1:1000	
PLANNING DRAWING ONLY - NOT FOR CONSTRUCTION PURPOSES	PROJECT: Cleanrath Wind Fa	Irm EIS			
	CLIENT: Cleanrath Wind Farm Ltd SCALE: 1:1000 ALAN LIPSCOMBE				
	PROJECT NO: 2681	DATE: 14.12.15	DRAWN BY: AL	TRAFFIC & TRANSPORT CONSULTANTS	

